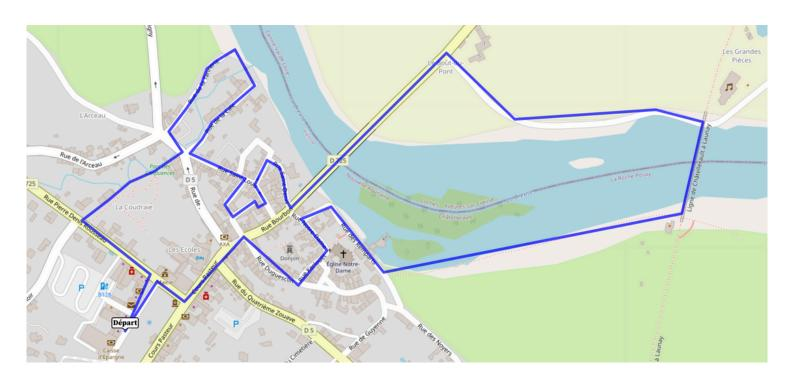
Salmon loop



The steps



Step 1: Turn right onto Rue Pierre-Denis Rousseau.



Step 2: Turn left onto Cour Pasteur then continue for a few meters onto Rue Bourbon.






Step 3: Turn right onto Rue Duguesclin and continue until the next street on the left.



Step 4: Turn left onto Rue Kerlouet then continue straight until the next street on the right.



Step 5: Turn right onto Rue des Remparts and continue on this street until the next stop.



Step 6: Take the pedestrian path on the left and continue straight on to Baignade.





Step 7: At La Baignade, go under the bridge then take the stairs on the right then the one in its continuation.

At the top of the stairs, turn right then cross the Creuse.

On the other side of the bridge, go forward for a few meters and take the path on the left to go back down and continue to the left to join the D725.



Step 8: Turn left onto the D725 and cross the point to reach La Roche-Posay.



Step 9: Turn into the first street on the right: rue Saint-Denis.






Step 10: At the end of the street, turn left onto Rue Saint-Barthélemy.



Step 11: Turn right onto Rue Saint-Louis and continue for a few meters.



Step 12: Turn right onto Rue du Portail and continue to the next intersection.



Step 13: At the end of the path, turn right and continue to the end of Rue Mirabeau.





Step 14: Turn left onto Rue Saint-Louis.



Step 15: Turn right onto Rue de la Cale and continue to the end of it.



Step 16: Turn left to join the path and cross the bridge to reach the end of Rue des Tanneries. Go back up Rue des Tanneries.



Step 17: Turn left onto Rue du Falk and cross the bridge.





Step 18: At the end of the bridge, turn right and take the stairs to reach the entrance to the Parc des Confluences. Cross the park to the exit.

Step 19: At the exit of the park, turn left onto Rue Pierre-Denis Rousseau.



Step 20: Turn right onto Boulevard Victor Hugo to reach the Tourist Office.

